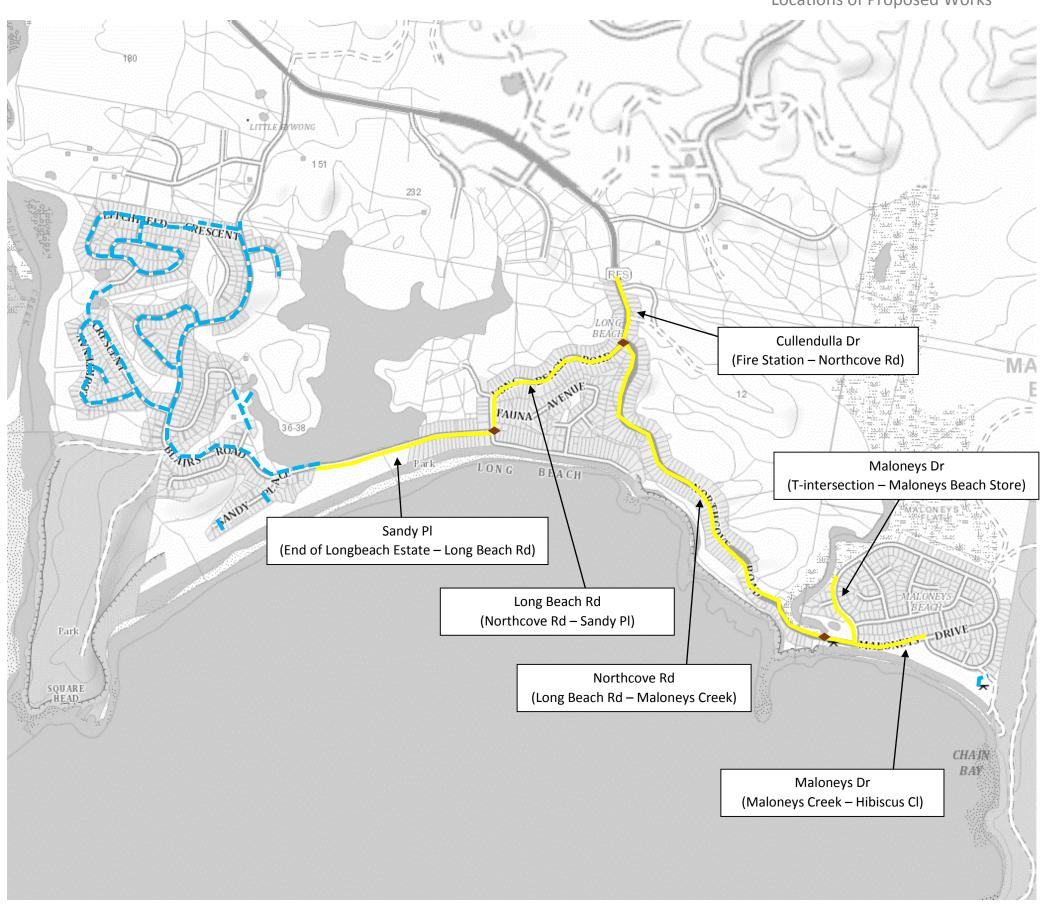


Map 1: Durras

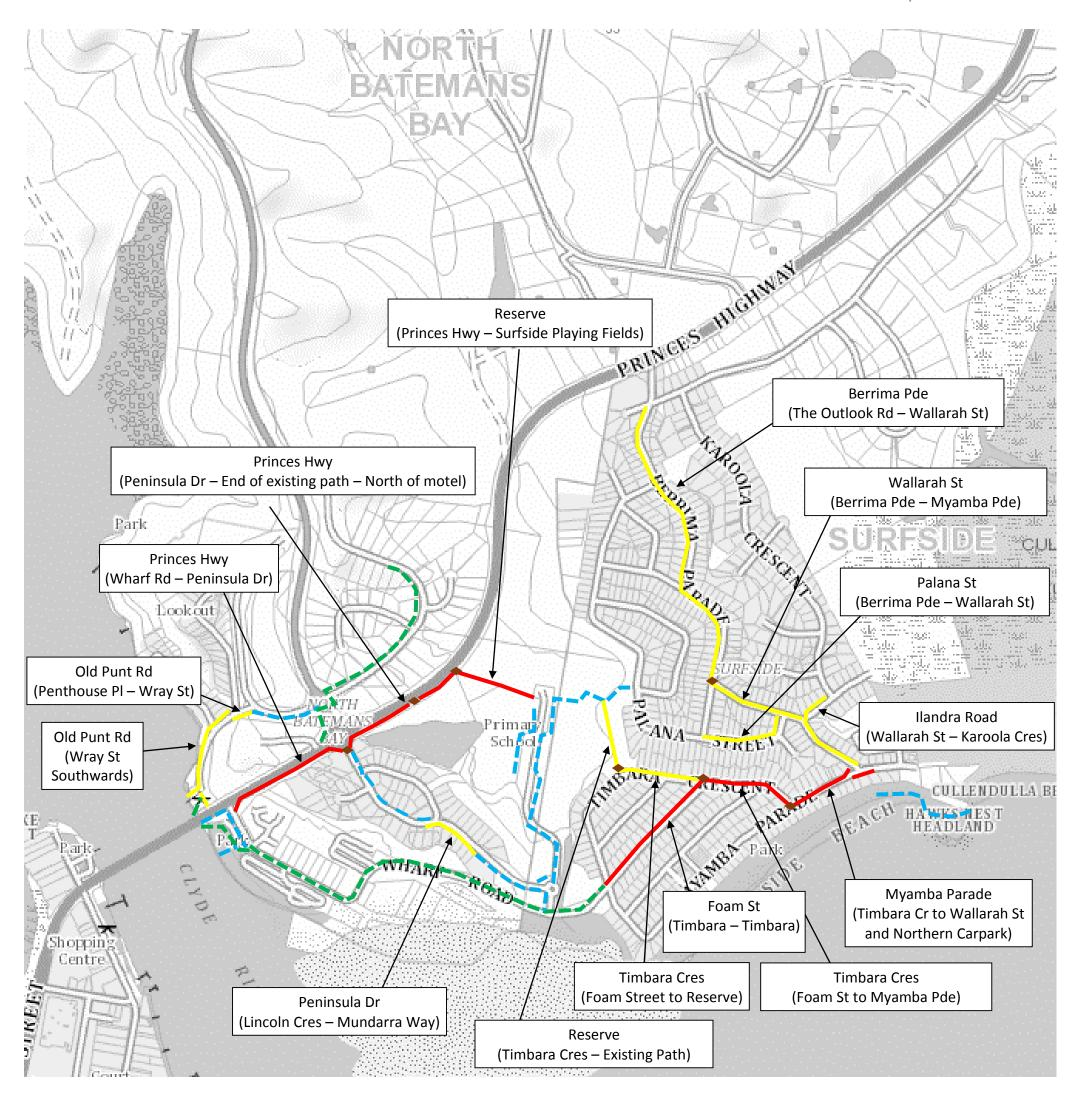


Eurobodalla Pathway Strategy Locations of Proposed Works



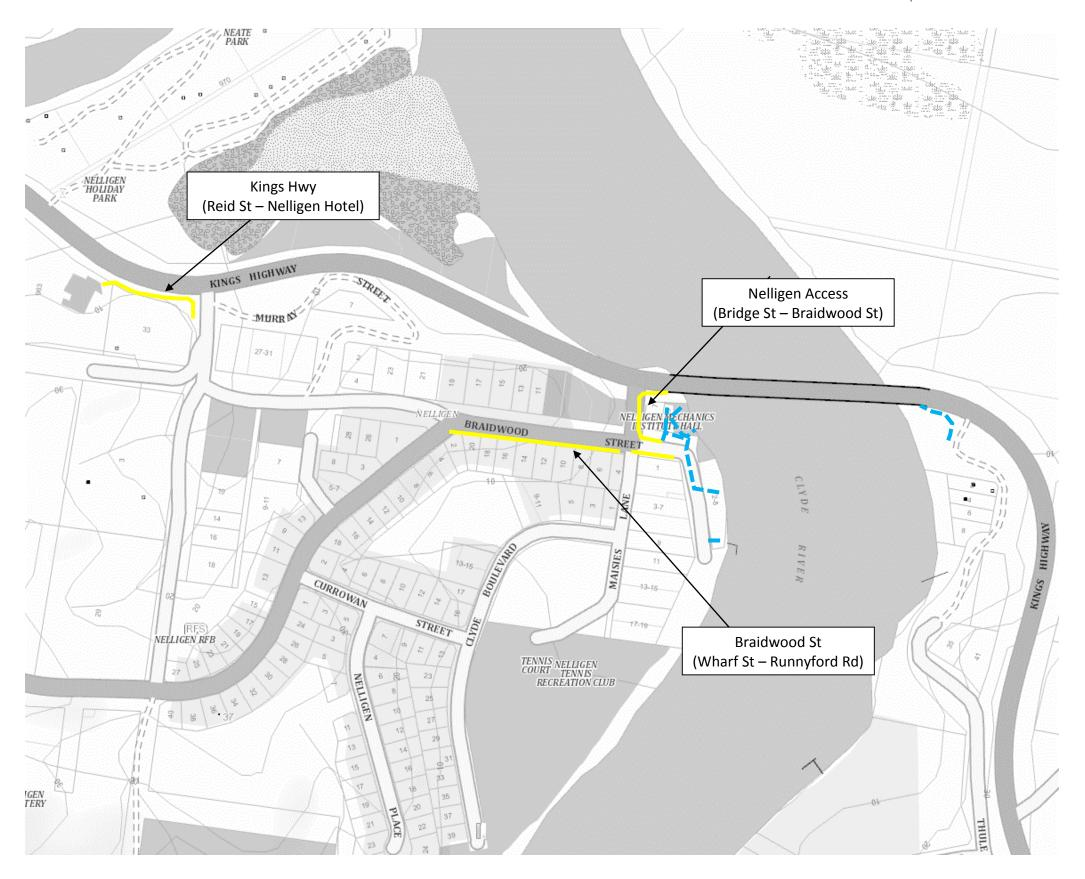
**Map 2: Long Beach – Maloneys Beach** 



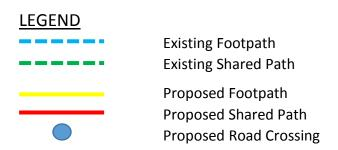


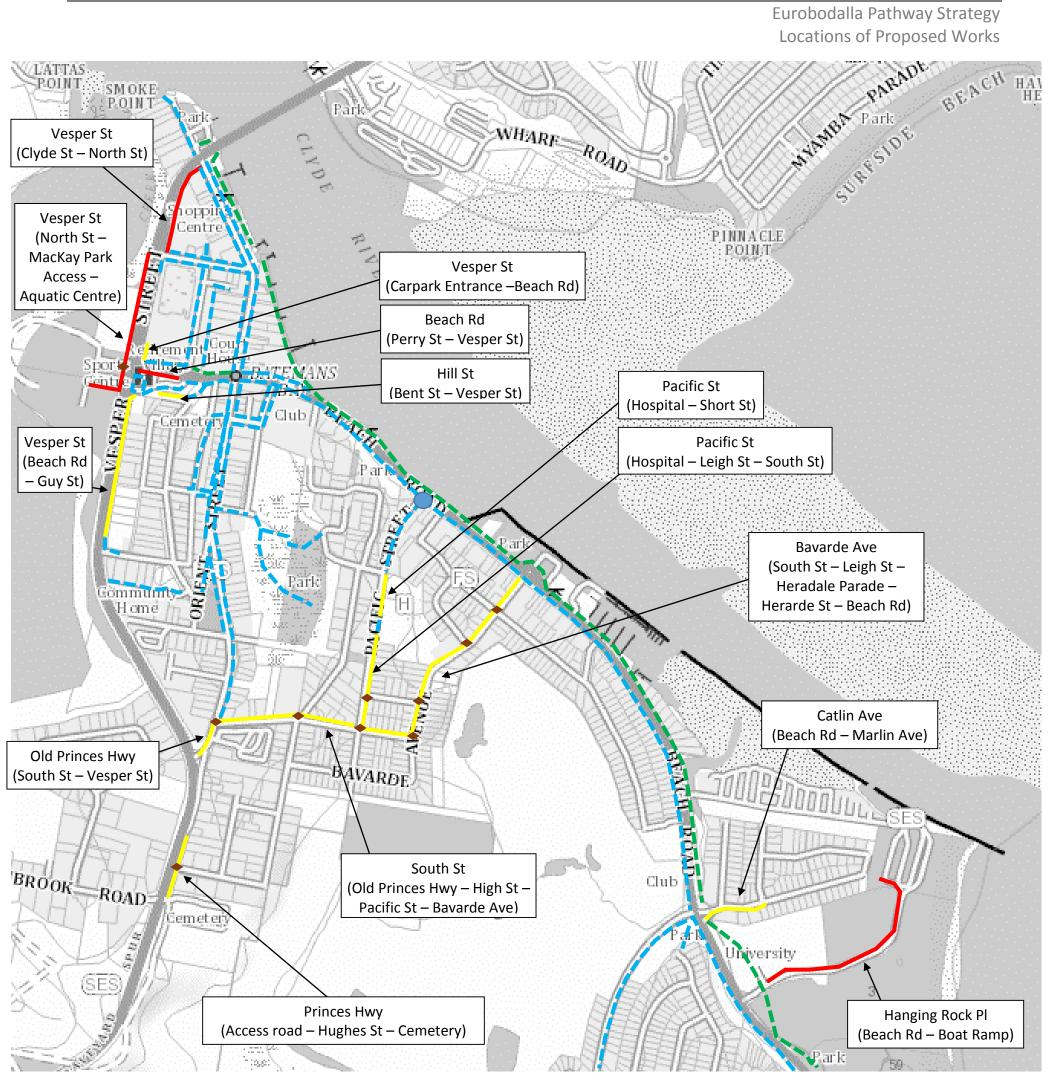
Map 3: North Batemans Bay / Surfside





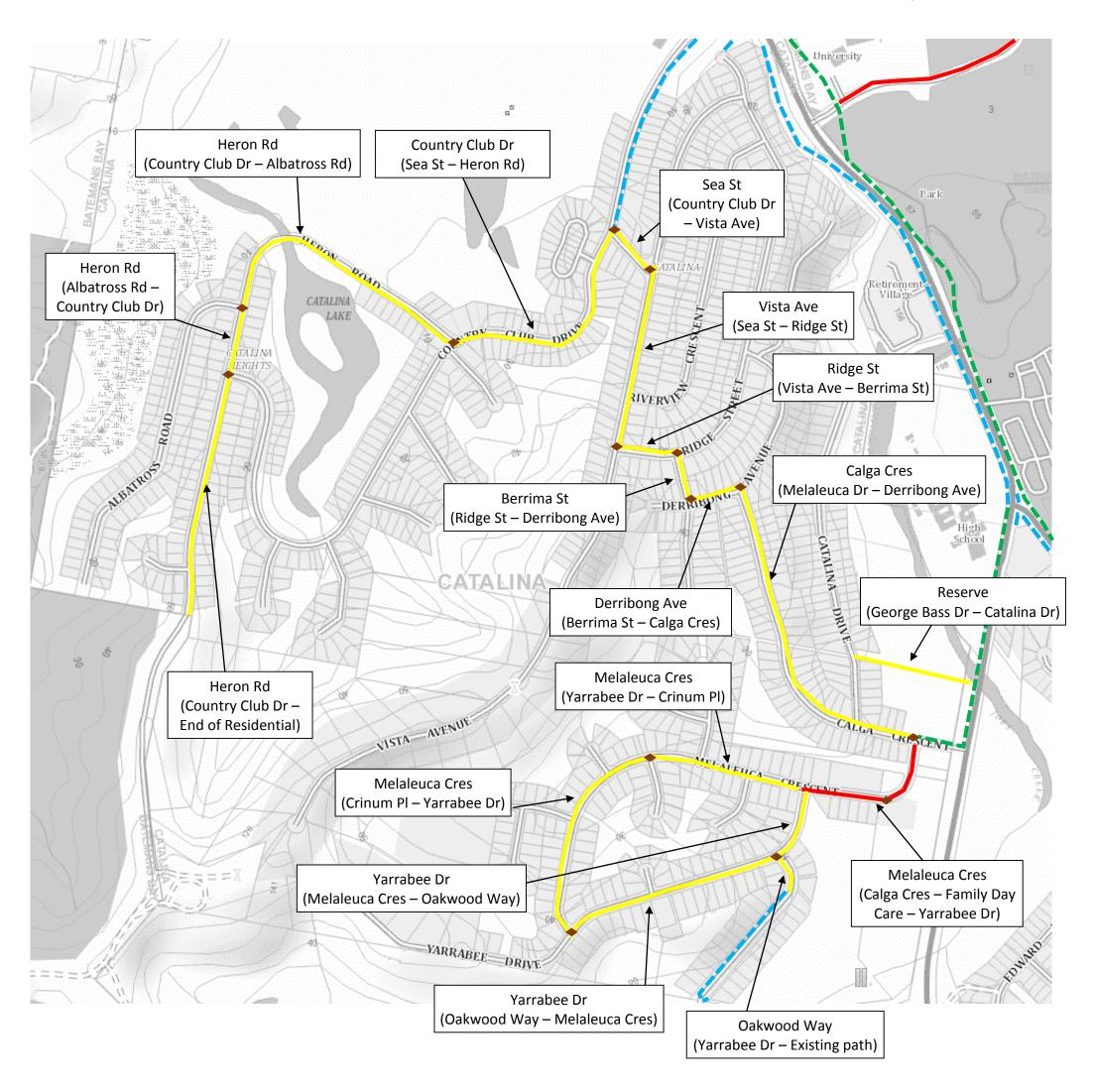
Map 4: Nelligen





**Map 5: Batemans Bay** 

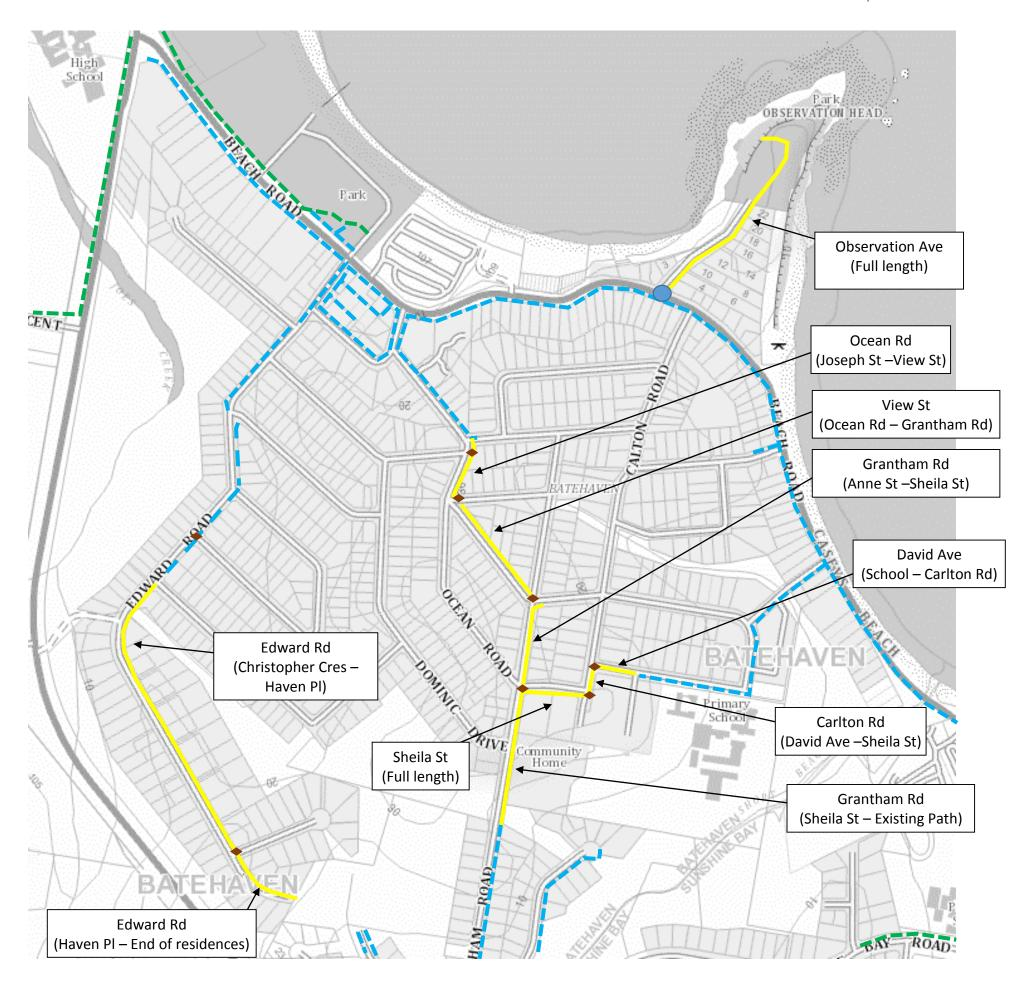




**Map 6: Catalina** 



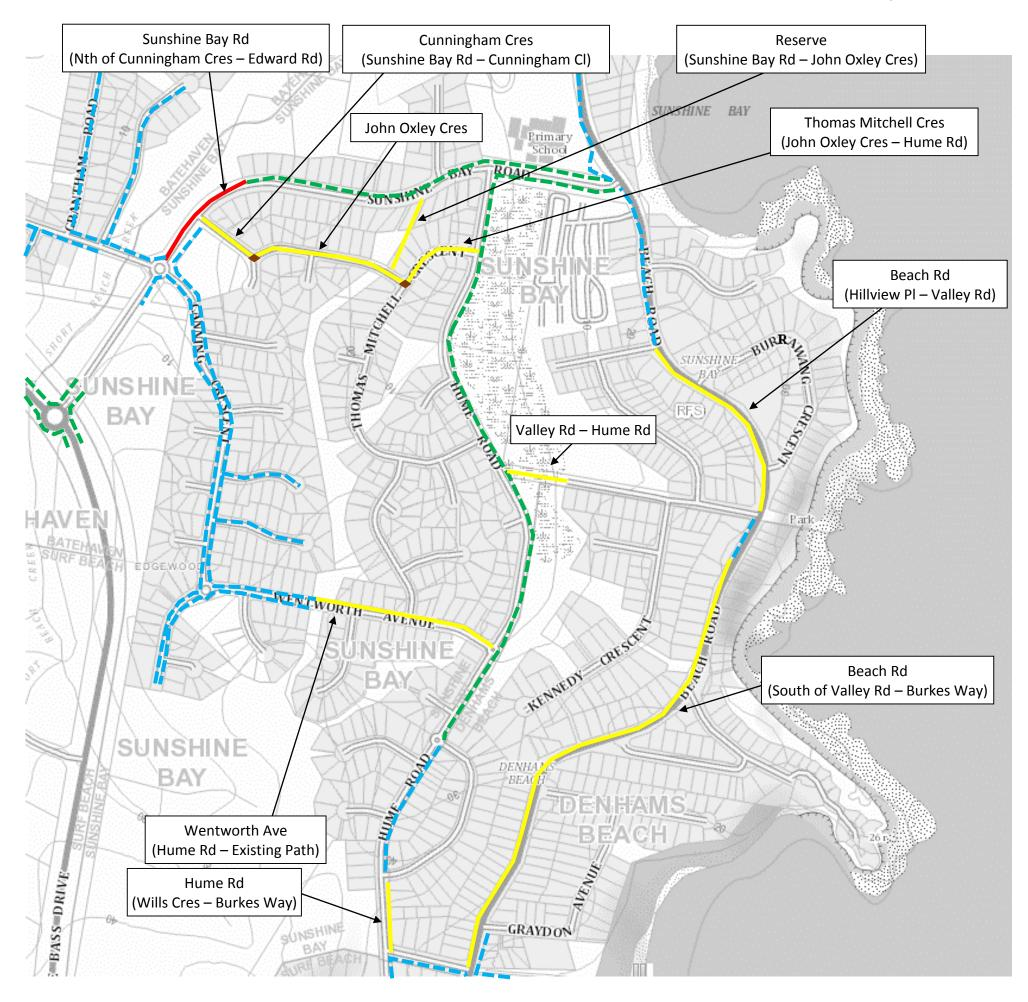




Map 7: Batehaven



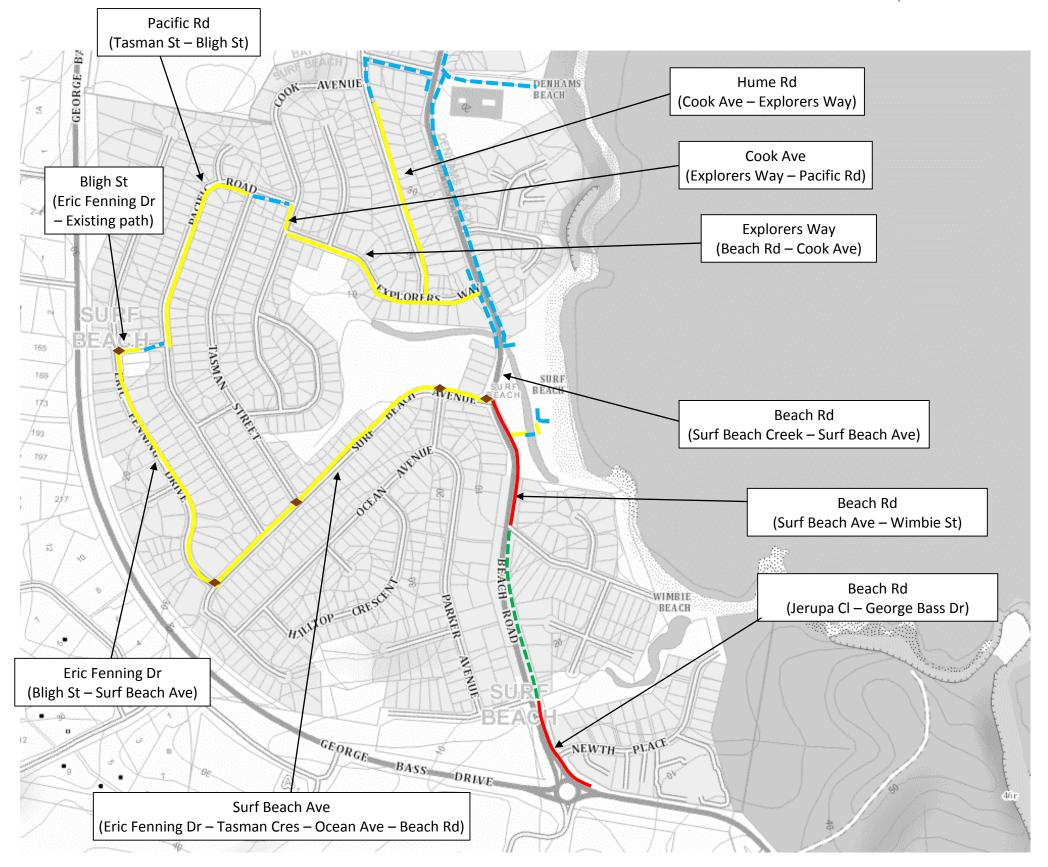




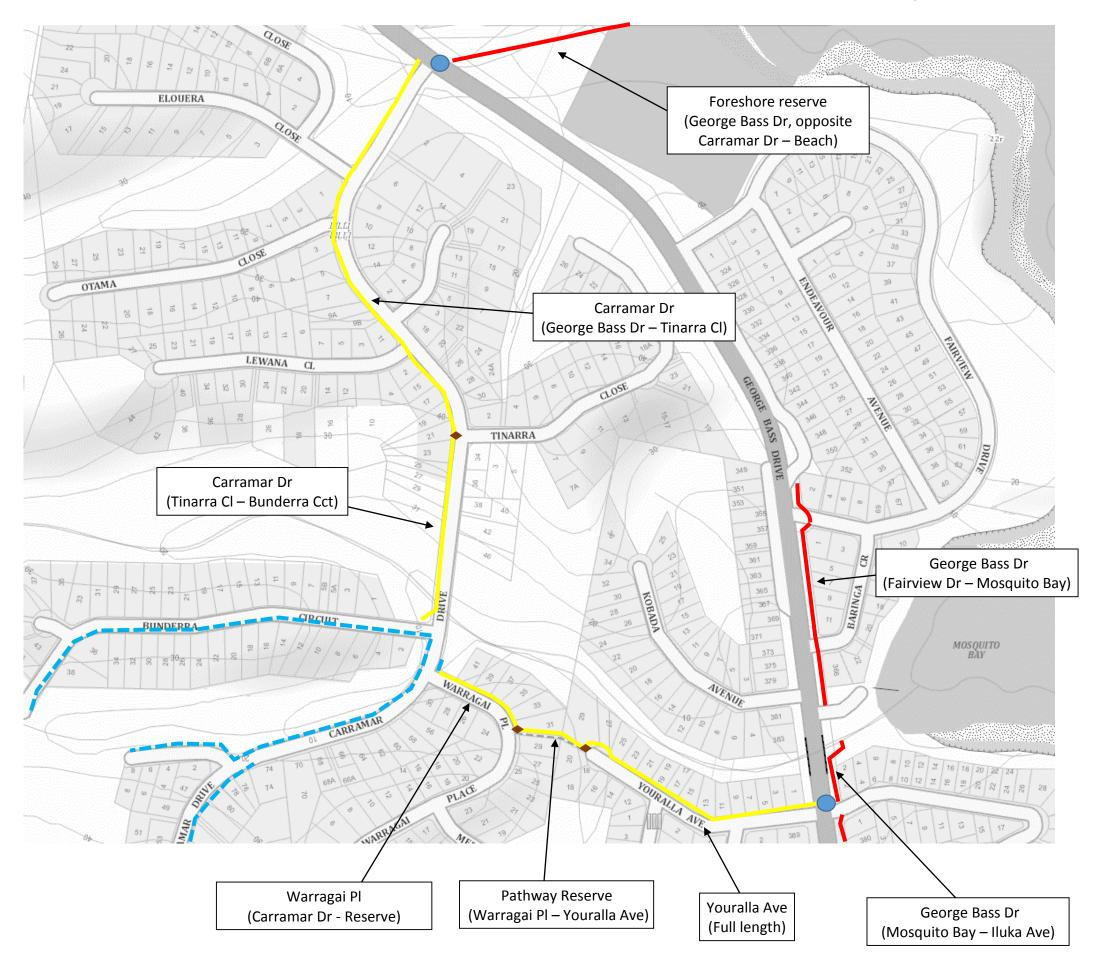
**Map 8: Sunshine Bay – Denhams Beach** 





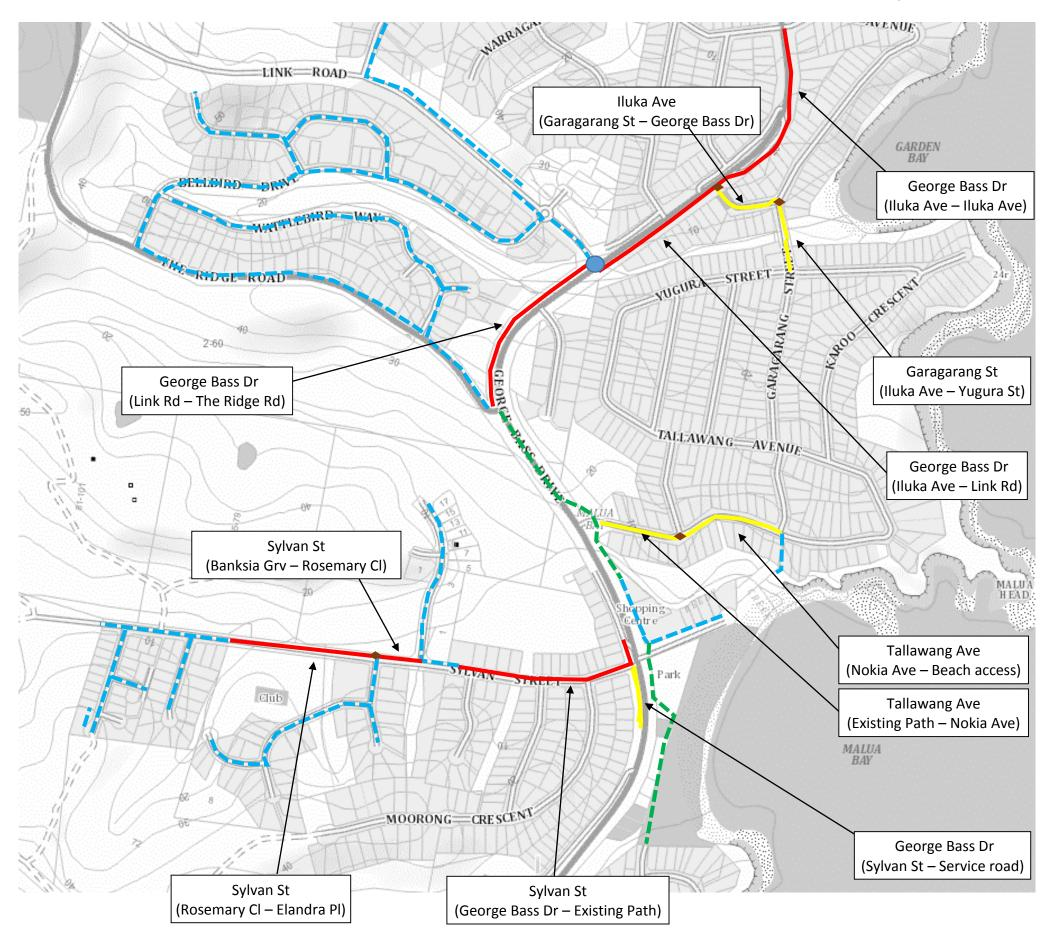


Map 9: Surf Beach




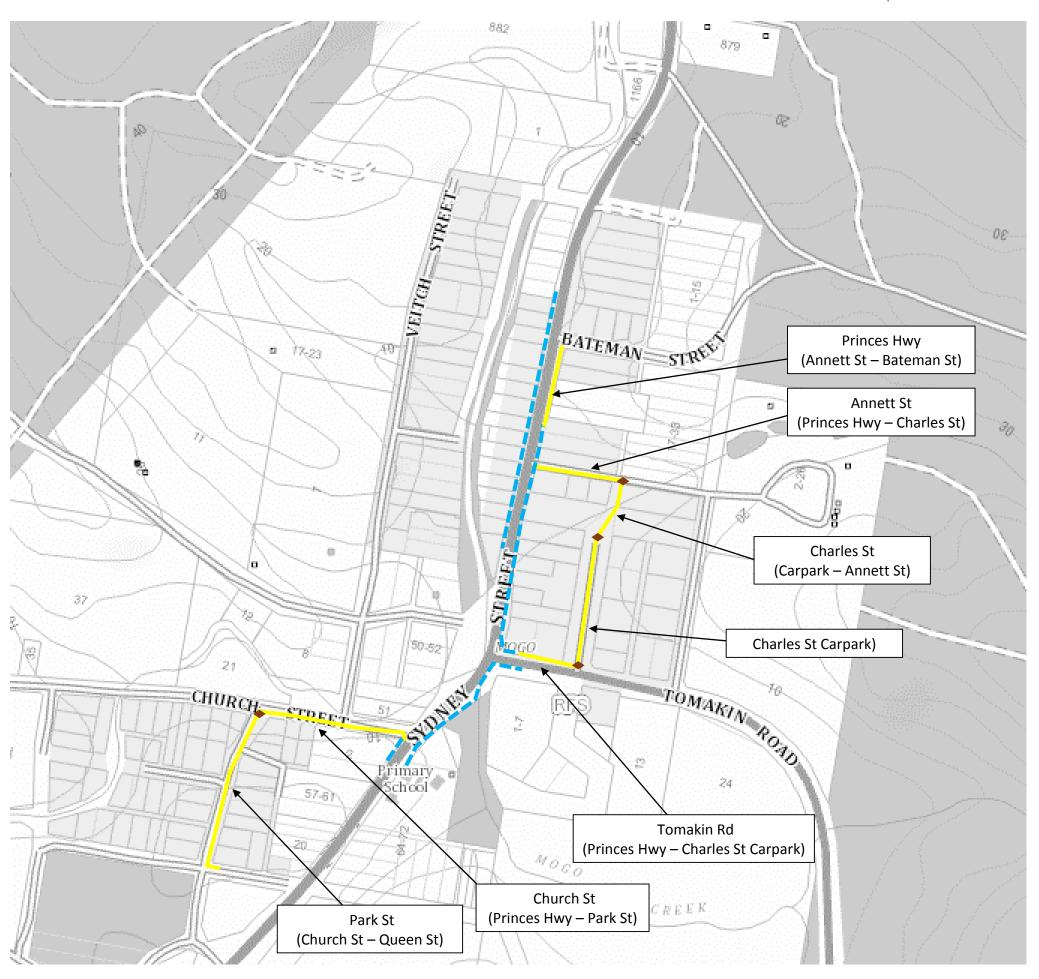
Map 10: Lilli Pilli / North Malua Bay





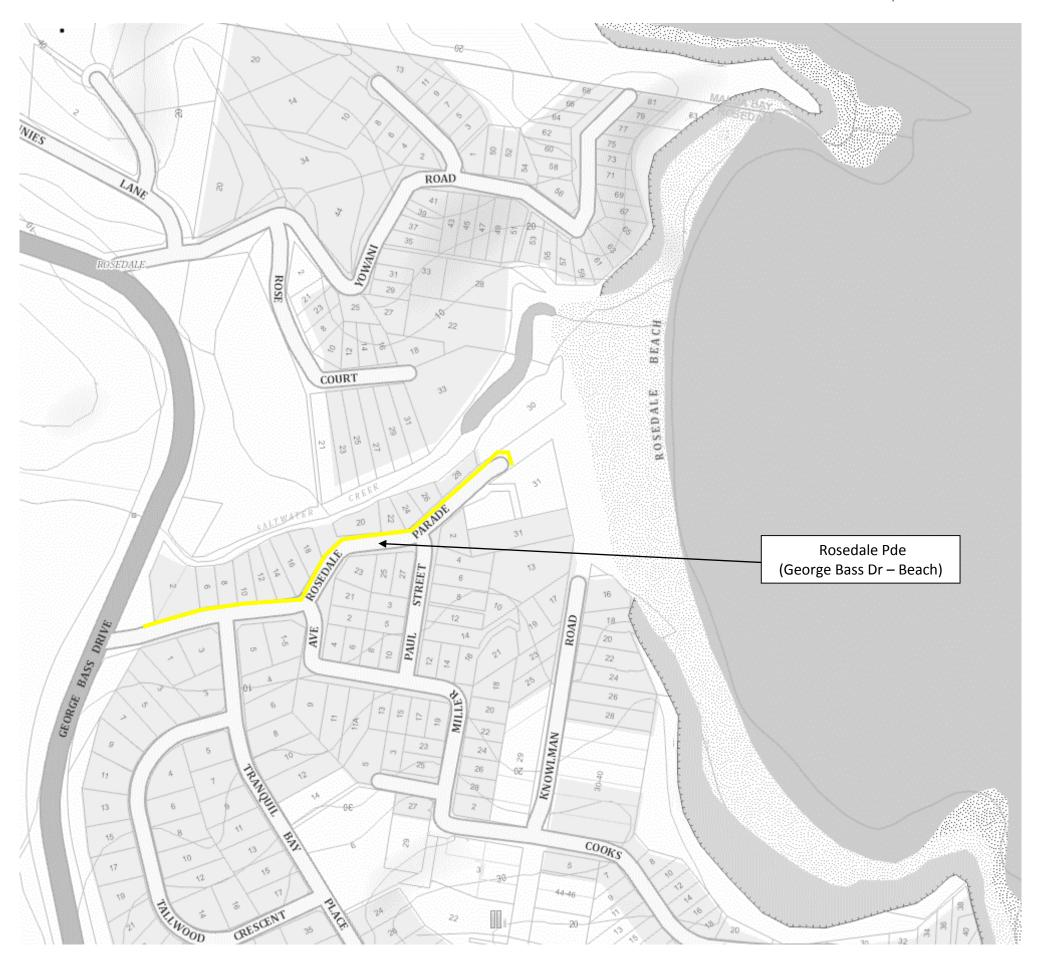
Map 11: Malua Bay





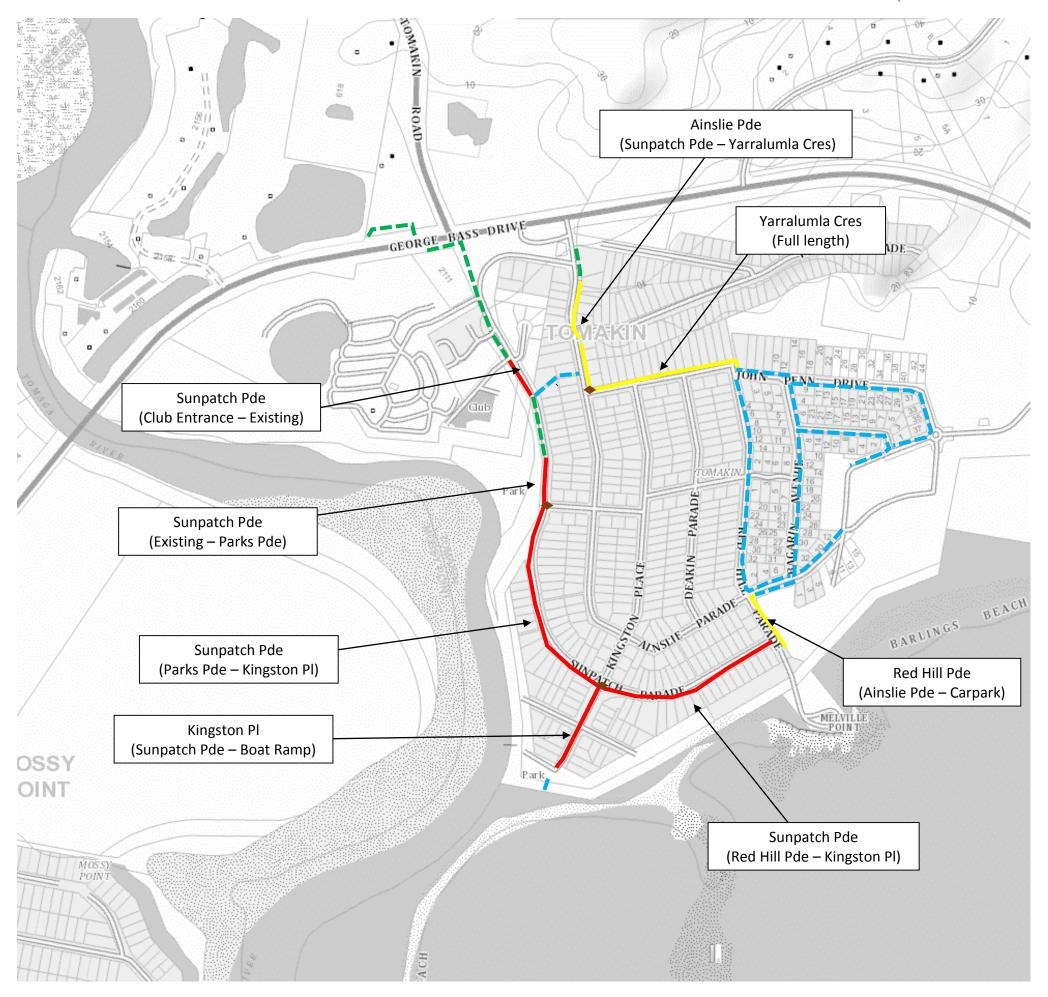
Map 12: Mogo





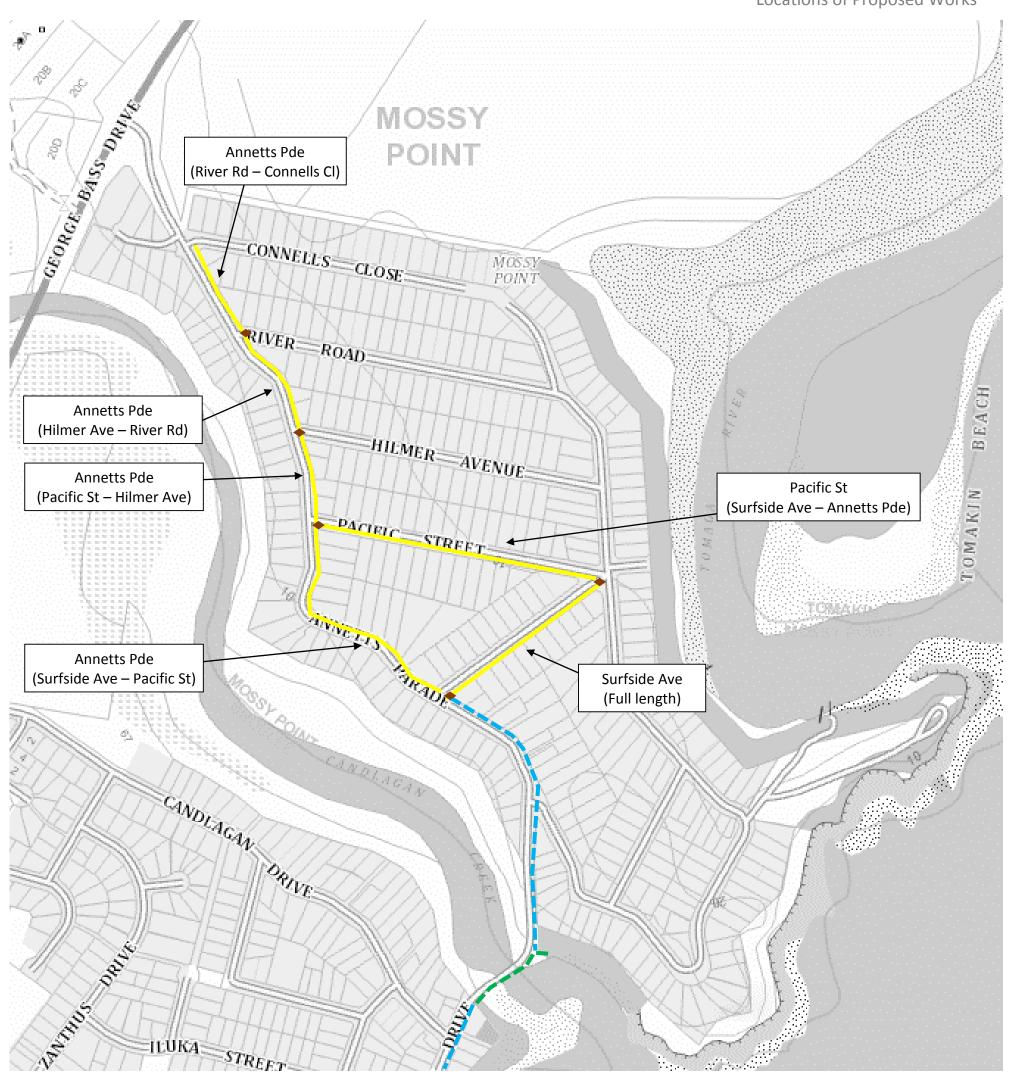
Map 13: Rosedale





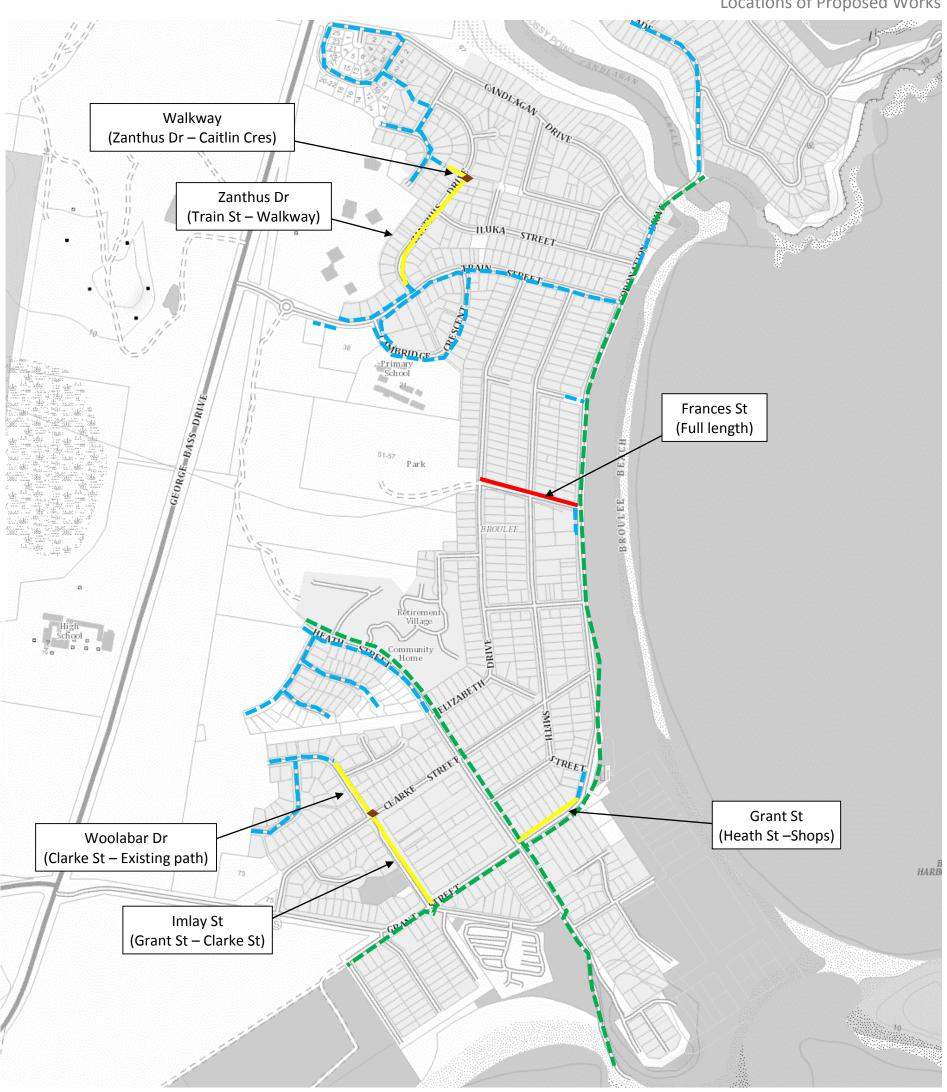
Map 14: Tomakin





Map 15: Mossy Point



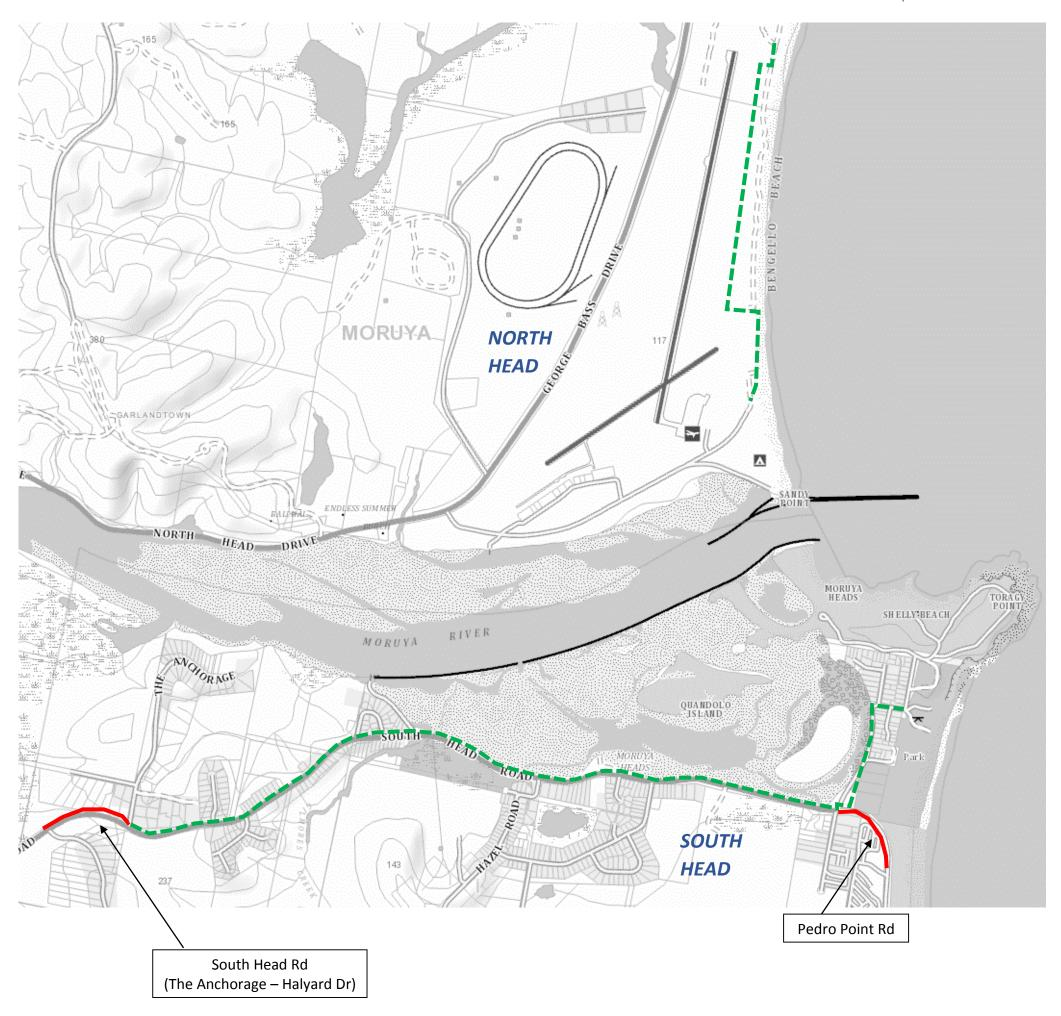


Map 16: Broulee

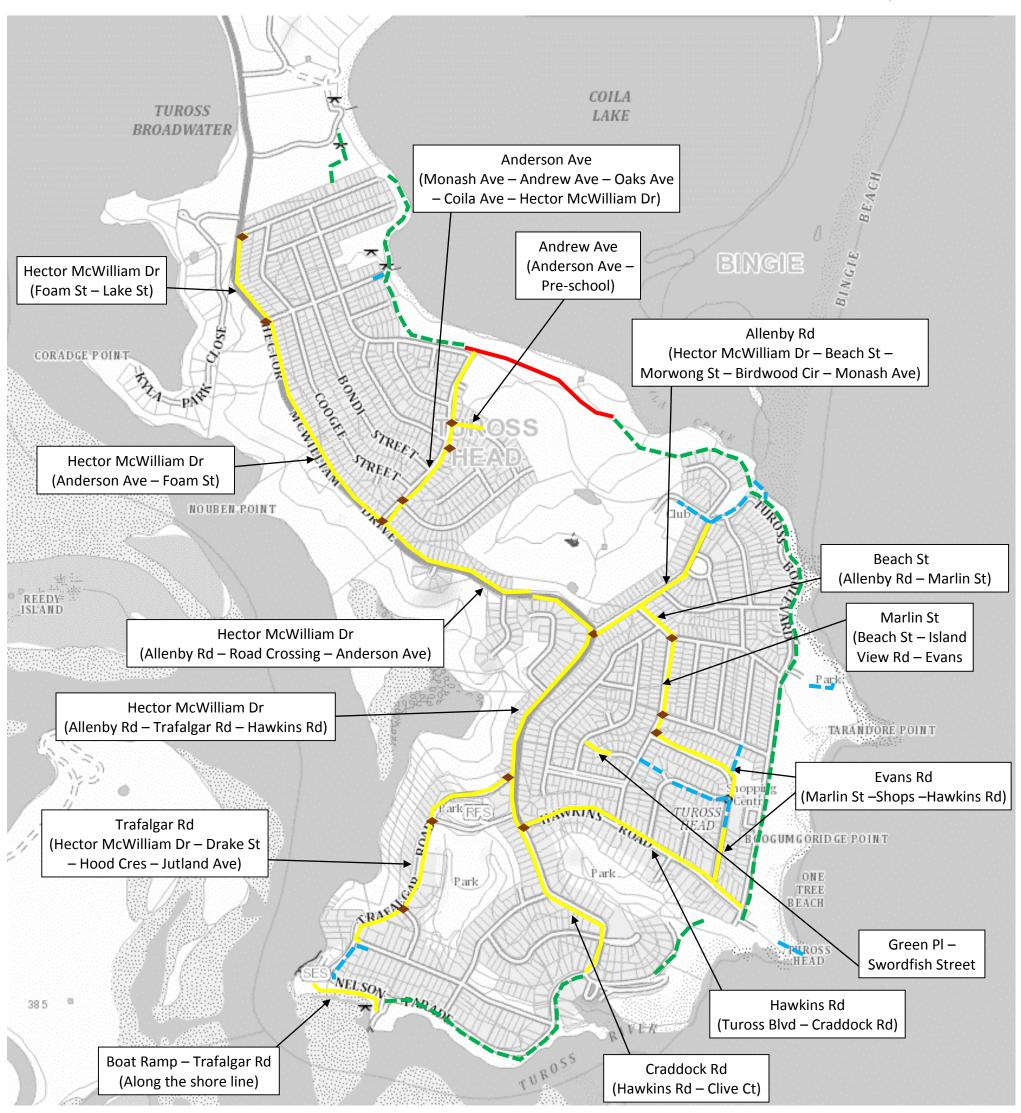


Map 17: Moruya

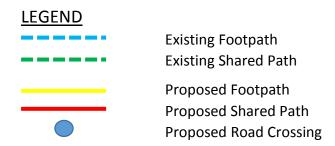
Bergalia St (Princes Hwy – Dwyers Creek Rd)

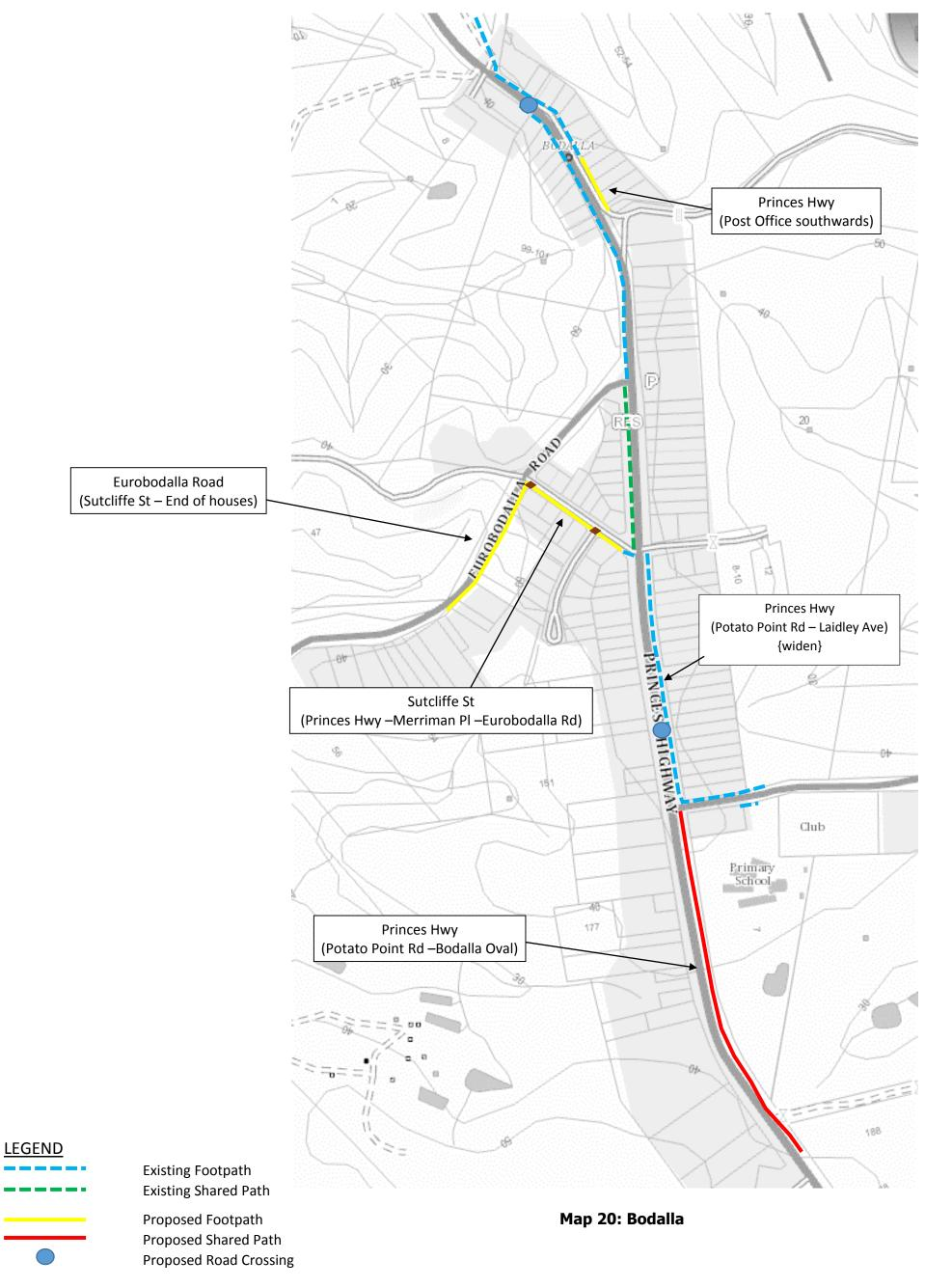


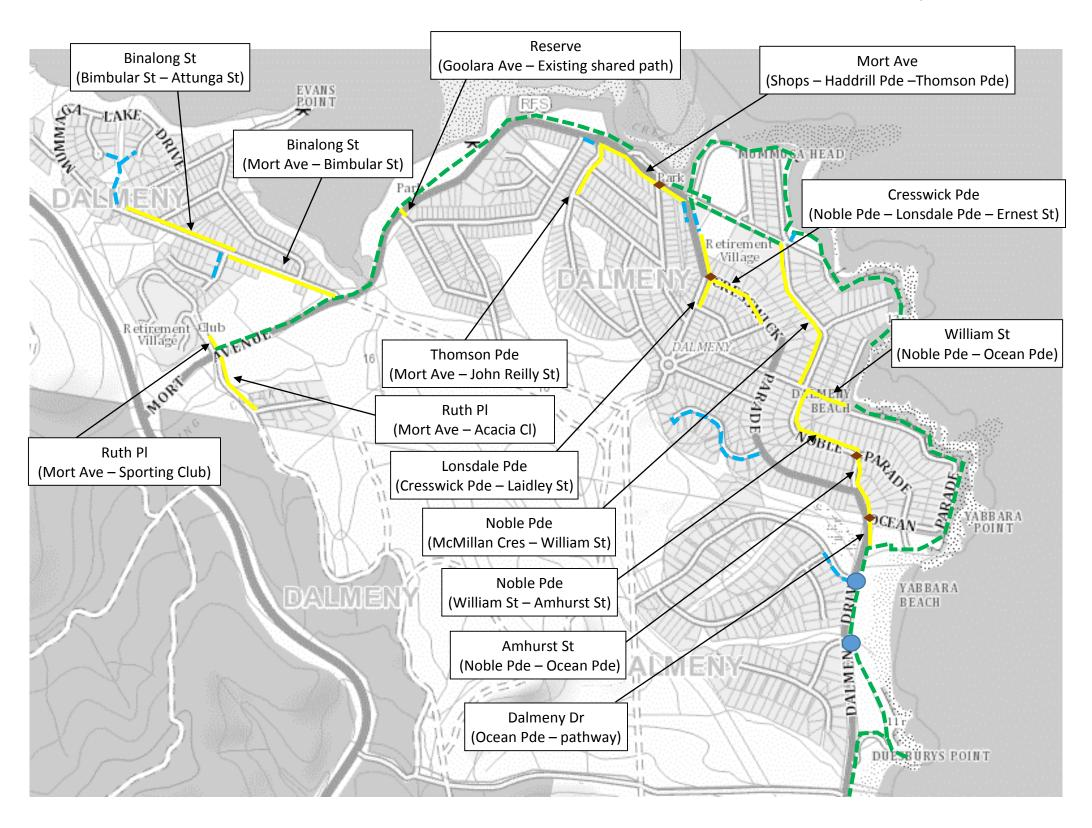
Map 18: Moruya Heads



Map 19: Tuross Head

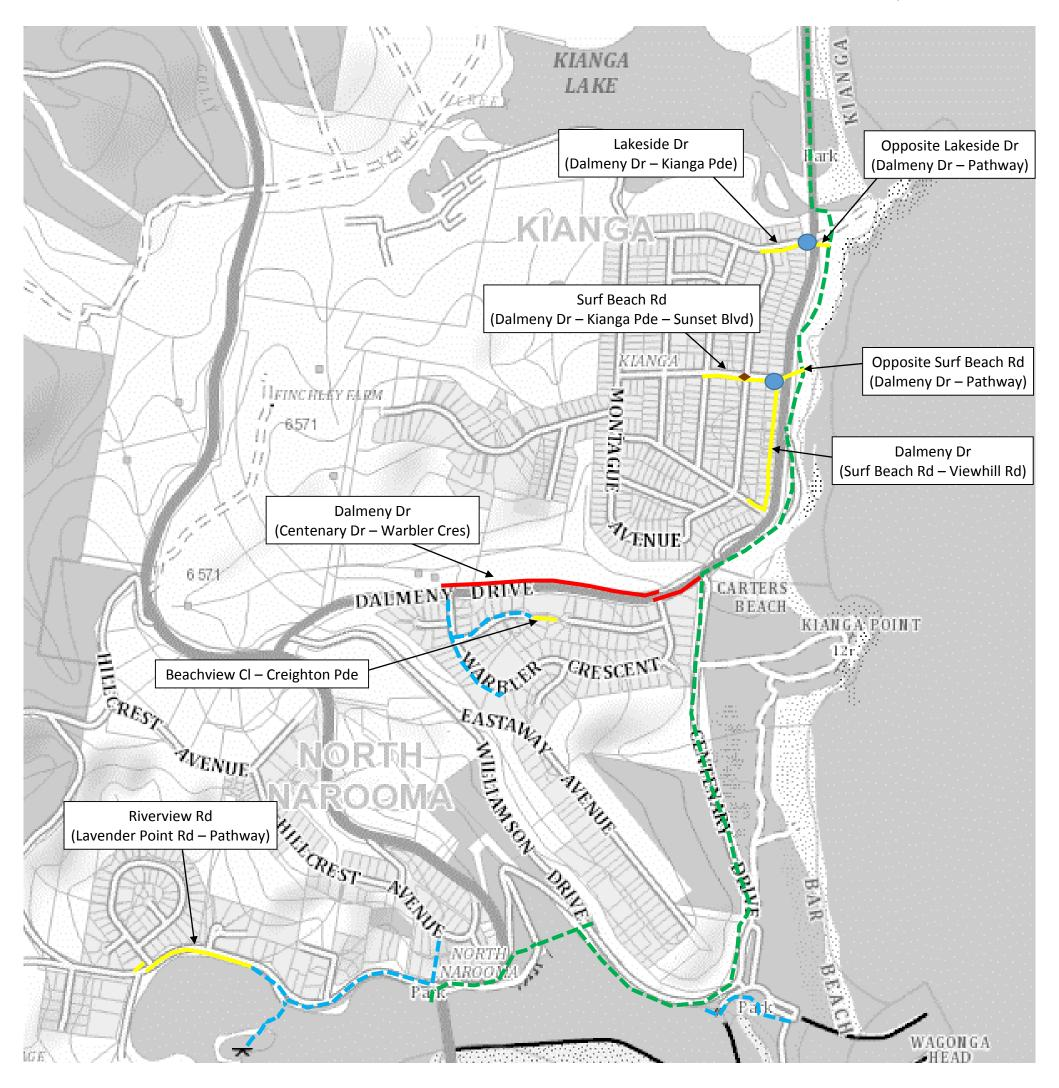






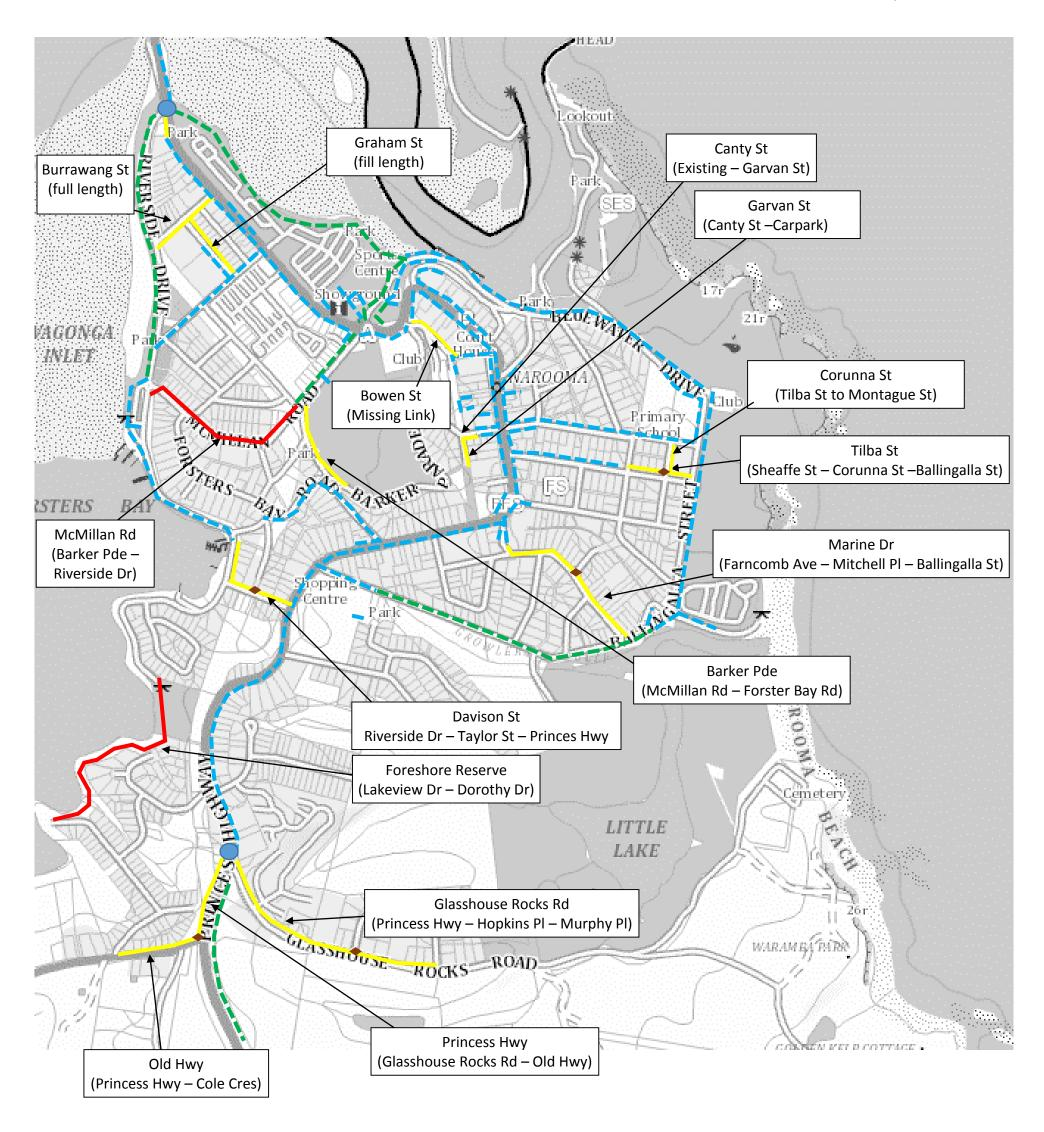
Map 21: Dalmeny





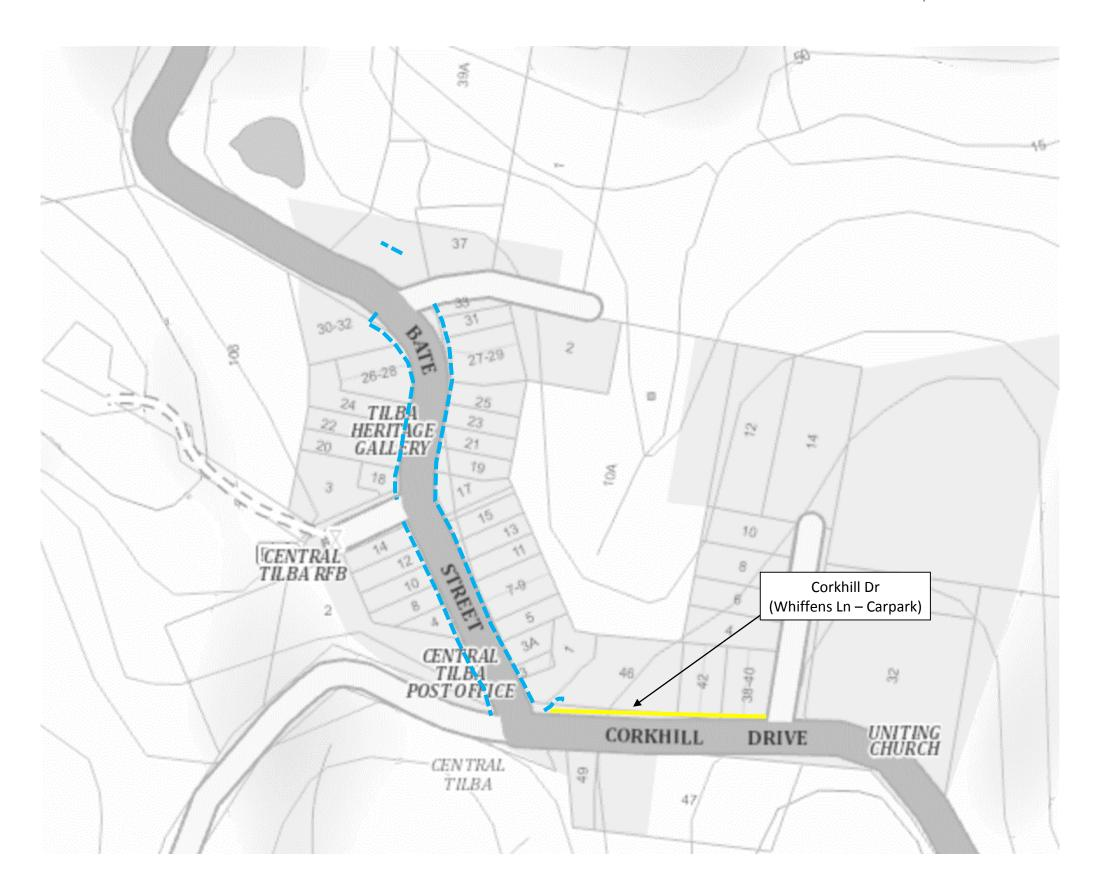
Map 22: Kianga / North Narooma





Map 23: Narooma





Map 24: Central Tilba